



CERRON Commercial Properties, LLC 21476 Grenada Avenue Lakeville, MN 55044 www.CERRON.com

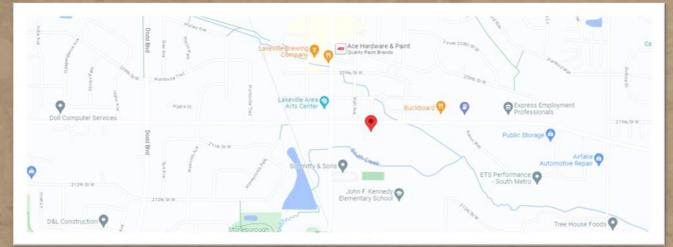
PROPERTY HIGHLIGHTS

- Approx. 10,488 SF Building on Approx. 1.87 Acre Site
- 2 Story Building
- Complete renovation in 2020
- Multiple private offices, open/ cubicle spaces & large group spaces
- 4 restrooms—2 on each floor
- Zoned OR
- Elevator / Security System / Storage Shed
- Parking Lot Resurfaced in 2021
- Dakota County PID#: 22-53800-01-010
- New boiler 2007
- Easement Agreement—access to rinks
- Asking Price: \$1,695,000

PROFESSIONAL OFFICE BUILDING 8670 210TH STREET W, LAKEVILLE, MN 55044

FOR SALE | OFFICE BUILDING






DISCLAIMER: The information contained herein is deemed reliable but is not guaranteed. We have not verified its accuracy nor do we make any warranty or representation about it. You and your tax and legal advisors should conduct your own investigation of the property and transaction.







DISCLAIMER: The information contained herein is deemed reliable but is not guaranteed. We have not verified its accuracy nor do we make any warranty or representation about it. You and your tax and legal advisors should conduct your own investigation of the property and transaction.







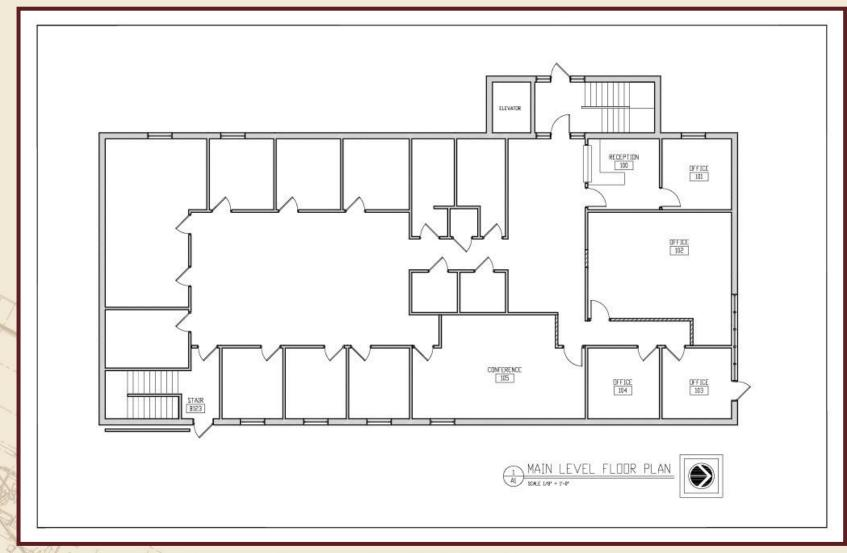
DISCLAIMER: The information contained herein is deemed reliable but is not guaranteed. We have not verified its accuracy nor do we make any warranty or representation about it. You and your tax and legal advisors should conduct your own investigation of the property and transaction.





Main Level Floor Plan

PROFESSIONAL OFFICE BUILDING 8670 210TH STREET W, LAKEVILLE, MN 55044



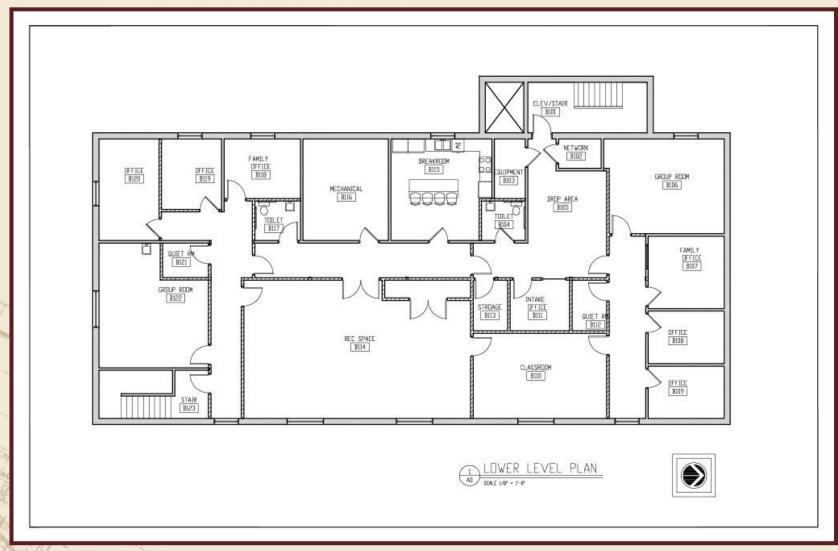
DISCLAIMER: The information contained herein is deemed reliable but is not guaranteed. We have not verified its accuracy nor do we make any warranty or representation about it. You and your tax and legal advisors should conduct your own investigation of the property and transaction.





Lower Level Floor Plan

PROFESSIONAL OFFICE BUILDING 8670 210TH STREET W, LAKEVILLE, MN 55044




DISCLAIMER: The information contained herein is deemed reliable but is not guaranteed. We have not verified its accuracy nor do we make any warranty or representation about it. You and your tax and legal advisors should conduct your own investigation of the property and transaction.













DISCLAIMER: The information contained herein is deemed reliable but is not guaranteed. We have not verified its accuracy nor do we make any warranty or representation about it. You and your tax and legal advisors should conduct your own investigation of the property and transaction.













DISCLAIMER: The information contained herein is deemed reliable but is not guaranteed. We have not verified its accuracy nor do we make any warranty or representation about it. You and your tax and legal advisors should conduct your own investigation of the property and transaction.







DISCLAIMER: The information contained herein is deemed reliable but is not guaranteed. We have not verified its accuracy nor do we make any warranty or representation about it. You and your tax and legal advisors should conduct your own investigation of the property and transaction.





815237 E

「社社が社会

10000

「日本の」の

15


DEPARTMENT OF PROPERTY TAXATION AND RECORDS, COUNTY OF DANOTA, STATE OF MINNESOTA.

er is Wrenzie Solaim, Berler 105-02, San A. Ison provide In the year 22----- on the land hereinbeitre describes helle been polit. Kas, pursuent to Winnessto Statutes, Section 27212, there are no altraueri towa and transfer antanasi into _____ dag of ______ 20____

Amy & Ktatha, Display, Opportment of Property Tootion and Resards

COUNTY RECORDER, COUNTY OF DANDTA, STATE OF MINNESOTA

needy settly that this part of 0.0 50100, 403109 was that in the office of the Davidy Records for



DISCLAIMER: The information contained herein is deemed reliable but is not guaranteed. We have not verified its accuracy nor do we make any warranty or representation about it. You and your tax and legal advisors should conduct your own investigation of the property and transaction.

387.55 N 8254'01' E

OUTLOT A

OUTLOT B

\$ 89'52'13" w

73.02 N 0075'00" E

1.4.214.00-0071.

23.90

N 6751'52" W

28

100

Ż

56.96 5 89'52'13" W

00'25'45

z

22

ġ



For more information, please contact: Bruce Rydeen 952.469.9444 brucer@cerron.com

SURVEYORS CERTIFICATE

STATE OF WHATSOTA 00,017 07

1. Josztásze do nemity centify that this pod was prepared by ne so under my direct augenvisor, is a buy classical land landways is the Social of Witnessite, their the point is a benefit, in the land landways is the Social of Witnessite, their the point is derived. This is the social of the social land landways is the social land landways of the social land landways is the social land landways of the social land landways and the social land landways of the social land landways of the social landway

Netwy Public, County, By Cammissian aspires

Na hatvitert kai sokokested ordine ris ce chamas, and by Wenness partie amort coporatile, or beat of sait independent Schar Denict No. 154, a Wenness partie amort coporatile, or beat of sait organizie.

Oxford 1min

Topologia

No.

Weequeries Linguage No. 221993

802671 945 83 526.4

240 Ota Own

by Grant D. Jacobras

result on the second set whereast for the factor for the total the total the test the test

let's get started!

Bruce Rydeen | 952.469.9444 | brucer@cerron.com CERRON Commercial Properties, LLC | 21476 Grenada Avenue | Lakeville, MN 55044

